Milestone #1 Agenda

- ¹ What is an ATP? Why have an ATP?
- ² Sonoma County ATP Scope & Approach
- ³ Vision & Goals
- ⁴ Advisory Body Role
- ⁵ Schedule
- ⁶ Local Conditions Discussion
- 7 Questions



Sonoma Countywide Active Transportation Plan

September 12, 2023

Fehr / Peers



Active Transportation Plan (ATP)

Active transportation refers to "humanpowered" modes of travel, like walking, biking, or using mobility devices.

What is an ATP?

Focuses on increasing access to active transportation modes by planning for infrastructure projects and supportive programs.

Why have an ATP?

Enables changes to enhance people's quality of life.

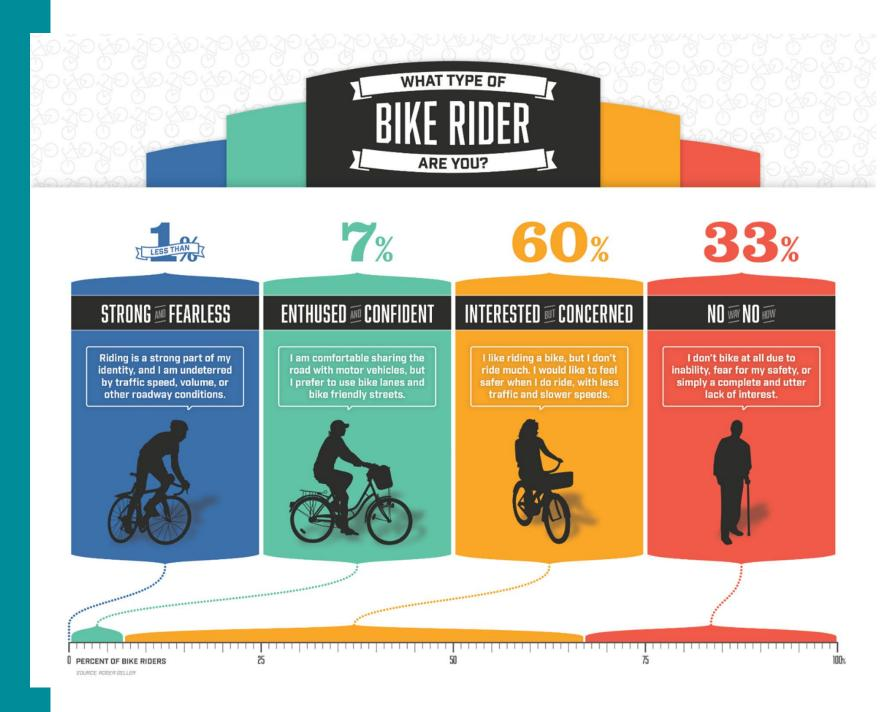
Allows for prioritized and coordinated improvements.

Meet eligibility requirements for grant funding.

Guides public and private investment.

All Ages & Abilities

Use analysis techniques like bicycle level of traffic stress to identify needs and opportunities regionally and locally



Incorporate Industry Best Practices







Multiuse Paths & Bike Highways



Street Crossings & Intersections



Attributes

Micromobility & Emerging Technology



Quick Build Projects



Amenities to Improve User Experience

Bicycle Facility Toolbox



Class III - Bike Route



Class II - Bike Lane

Possible Low-Stress Facilities



Class IV - Separated Bike Lane



Class IIIB - Bike Boulevard



Class IIB -Buffered Bike Lane



Class I - Shared-Use Path

Pedestrian Facilities Toolbox





Sidewalk



Crosswalk



Rectangular Rapid Flashing Beacon



Curb Extension



Leading Pedestrian Interval



Pedestrian-Hybrid Beacon

Programas de tarifas con descuento

Todos

- Descuentos en pases ofertas aprox. 30% de descuento para pasajeros frecuentes
- 10% de descuento con Clipper

Mayores/ADA y Jóvenes

- 50% de descuento en tarifas en efectivo y Clipper (\$1) y pases
- Tarifa plana de \$3 en Connect

Programas de bajos ingresos

- Adultos: 50% de descuento sobre la tarifa en efectivo (Clipper START)
- Jóvenes: Pase para Joven Gratis!
- Personas de la tercera edad/ADA: Asistencia para tarifas d bajos ingresos (LIFA) + Pase de autobús local gratuito de Marín Transit



IARIN \$20 OCAL





Engagement



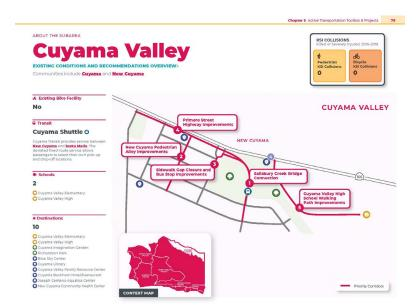


Funding & Implementation

Identify priorities for implementation

Align federal, state, regional funding opportunities





CUYAMA VALLEY PROJECT

Salisbury Creek Bridge Connection

Recommendations © Pedestrian/Bike Bridge

ison Park to Cuyama Valley Family Resource Cente

🗲 Caltrans





Chapter 6 Active Transportation Toolbox & Projects 83

O Access to Parks) O Access to Recreation) O Access to Schools) O Access to Transit)

Collision His

Sonoma County & Local ATPs

Elements of each task inform regional and local plans

Scope of Work



Anticipated Outline for the Local Plans

- » Introduction
- » Community Profile & Walking, Biking & Rolling Today
- » Community & Stakeholder Engagement
- » Vision, Goals & Objectives
- » Advancing Active Transportation
 - Infrastructure Improvements
 - Programs, Policies & Practices
- » Implementation: Local Considerations
- » Appendix (Reference Countywide Plan)
- » Glossary (Reference Countywide Plan)

Anticipated Outline for the Countywide Plan

VOLUME I: WALKING, BIKING, ROLLING ACROSS THE COUNTY

- » Cover
- » Acknowledgments
- » Table of Contents
- » Executive Summary
- » Introduction
- » Countywide Context & Conditions Today
- » Community & Stakeholder Engagement
- » Vision, Goals & Objectives
- » Countywide Priorities
 - Regional Routes
 - Countywide Network & Project List
 - Programs, Policies & Practices

VOLUME II: LOCAL COMMUNITY PLANS

» Local Active Transportation Plans

VOLUME III: IMPLEMENTATION STRATEGY

- » Cost Estimates
- » Funding

VOLUME IV: APPENDICES & GLOSSARY



Anticipated Outline for the Local Plans

- » Introduction
- » Community Profile & Walking, Biking & Rolling Today
- » Community & Stakeholder Engagement
- » Vision, Goals & Objectives
- » Advancing Active Transportation
 - Infrastructure Improvements
 - Programs, Policies & Practices
- » Implementation: Local Considerations
- » Appendix (Reference Countywide Plan)
- » Glossary (Reference Countywide Plan)

Anticipated Outline for the Countywide Plan

VOLUME I: WALKING, BIKING, ROLLING ACROSS THE COUNTY

- » Cover
- » Acknowledgments
- » Table of Contents
- » Executive Summary
- » Introduction
- » Countywide Context & Conditions Today
- » Community & Stakeholder Engagement
- » Vision, Goals & Objectives
- » Countywide Priorities
 - Regional Routes
 - Countywide Network & Project List
 - Programs, Policies & Practices

VOLUME II: LOCAL COMMUNITY PLANS

» Local Active Transportation Plans

VOLUME III: IMPLEMENTATION STRATEGY

- » Cost Estimates
- » Funding

VOLUME IV: APPENDICES & GLOSSARY



The transportation system is safe and inviting for people of all ages and abilities to walk, bike, and roll for everyday transportation and recreation, by providing a continuous and interconnected network linking daily activities and housing, and supported by programs and policies that encourage walking, biking, and rolling.

COUNTYWIDE GOALS AND DESCRIPTIONS - DRAFT

Connected and Reliable

Deliver a continuous network that allows people of all ages and abilities to use a variety of transportation types easily, affordably, and dependably.

Safe and Well-Maintained

Create and sustain a high-quality and low-stress active transportation network. Employ Vision Zero and Safety Plan policies and strategies to advance this goal.

Community Oriented and Place-Based

Tailor projects to urban, suburban, and rural communities, that support a diversity of uses and users and create community through active transportation.

Local Focus



What from the Countywide Vision and Goals resonates with your community? What is missing for your community?



Countywide & Local Coordination

Committee Coordination

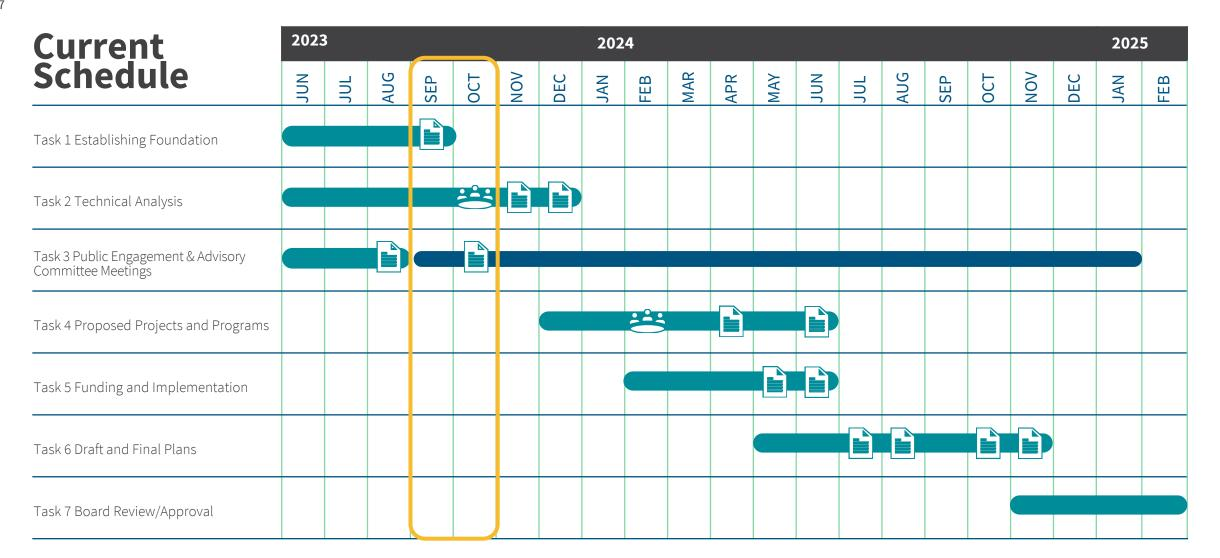
- Regular Updates to CBPAC
- Milestone Updates to Local and Regional Bodies

- Regular Coordination through SCTA's CBPAC
- Milestone updates to established SCTA/RCPA committees
- Milestone updates to local bicycle and pedestrian advisory bodies
- Board/council presentations

Countywide & Local Coordination

City of Sebastopol: Engagement & Planning Commission Coordination

Topics	Estimated Timeframes	
	Planning Commission	Community Engagement
Draft Existing Conditions, Needs, and Opportunities	September 12, 2023	SeptNov. 2023
Draft Project, Policies, Programs	April 9, 2024	Spring/Summer 2024
Public Draft Plan	November 12, 2024	Fall/Winter 2024



MEETINGS

WORKSHOP

TASK

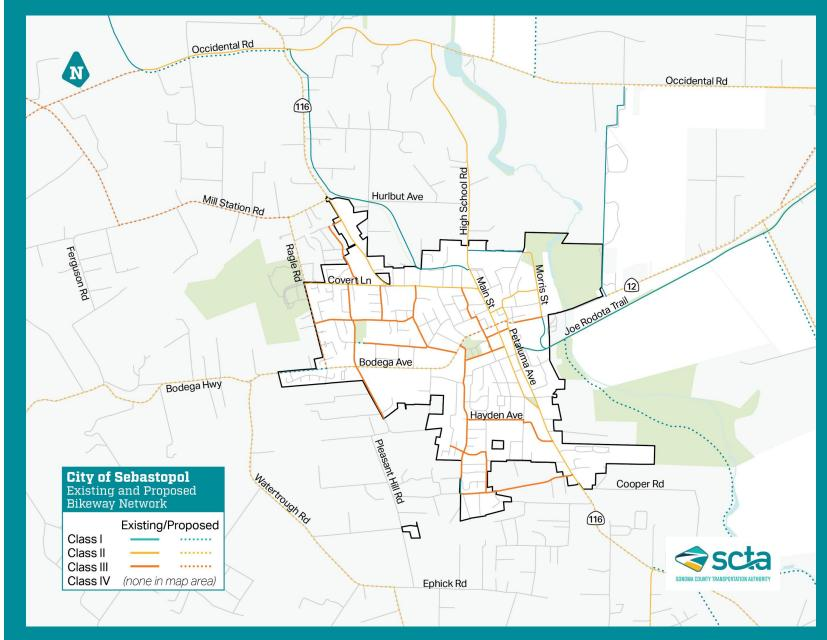
DELIVERABLE

17

WORK PERIOD

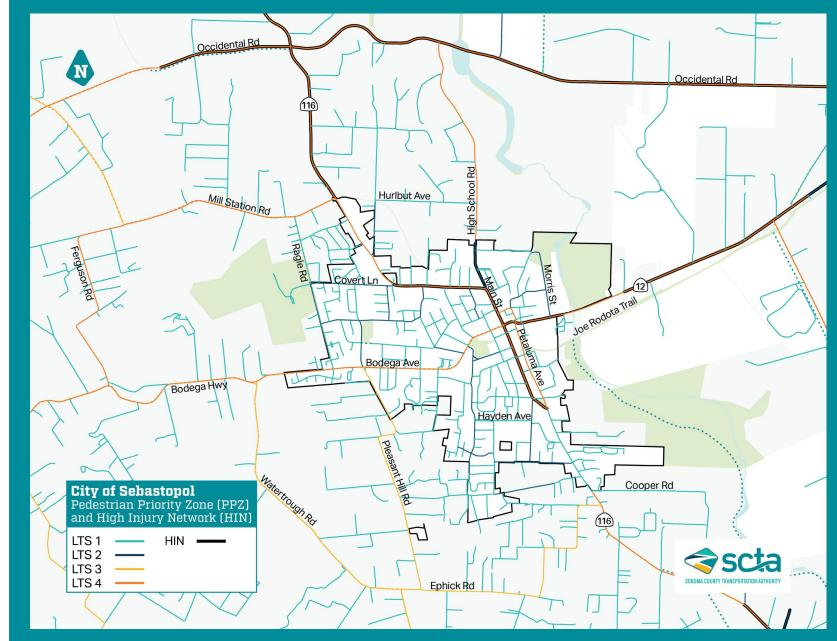
- **1. Establishing Foundation**
- 2. Technical Analysis
- 3. Engagement & Coordination
- 4. Projects & Programs
- 5. Funding & Implementation
- 6. Draft & Final Plans
- 7. Board Review & Approval

Existing & Planned Facilities



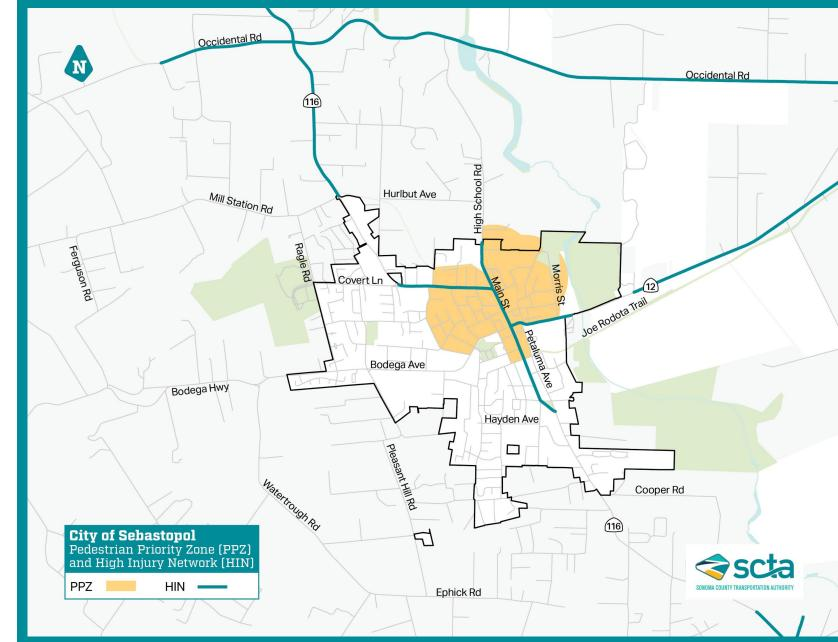
- 1. Establishing Foundation
- 2. Technical Analysis
- 3. Engagement & Coordination
- 4. Projects & Programs
- 5. Funding & Implementation
- 6. Draft & Final Plans
- 7. Board Review & Approval

Preliminary LTS Results



- 1. Establishing Foundation
- 2. Technical Analysis
- 3. Engagement & Coordination
- 4. Projects & Programs
- 5. Funding & Implementation
- 6. Draft & Final Plans
- 7. Board Review & Approval

Preliminary Priority Pedestrian Zone



- 1. Establishing Foundation
- 2. Technical Analysis

3. Engagement & Coordination

- 4. Projects & Programs
- 5. Funding & Implementation
- 6. Draft & Final Plans
- 7. Board Review & Approval

Community Engagement Questions

- What are your experiences with active transportation today?
- What do you think are the needs, barriers, or opportunities for active transportation travel today and in the future?
 - We are looking for location-specific ideas, about existing or future facilities, as well as programmatic solutions

SCTA Project webpage:

https://scta.ca.gov/planning/countywide-active-transportationplan/ Project Website and Survey coming soon!



Questions?

Fehr / Peers

